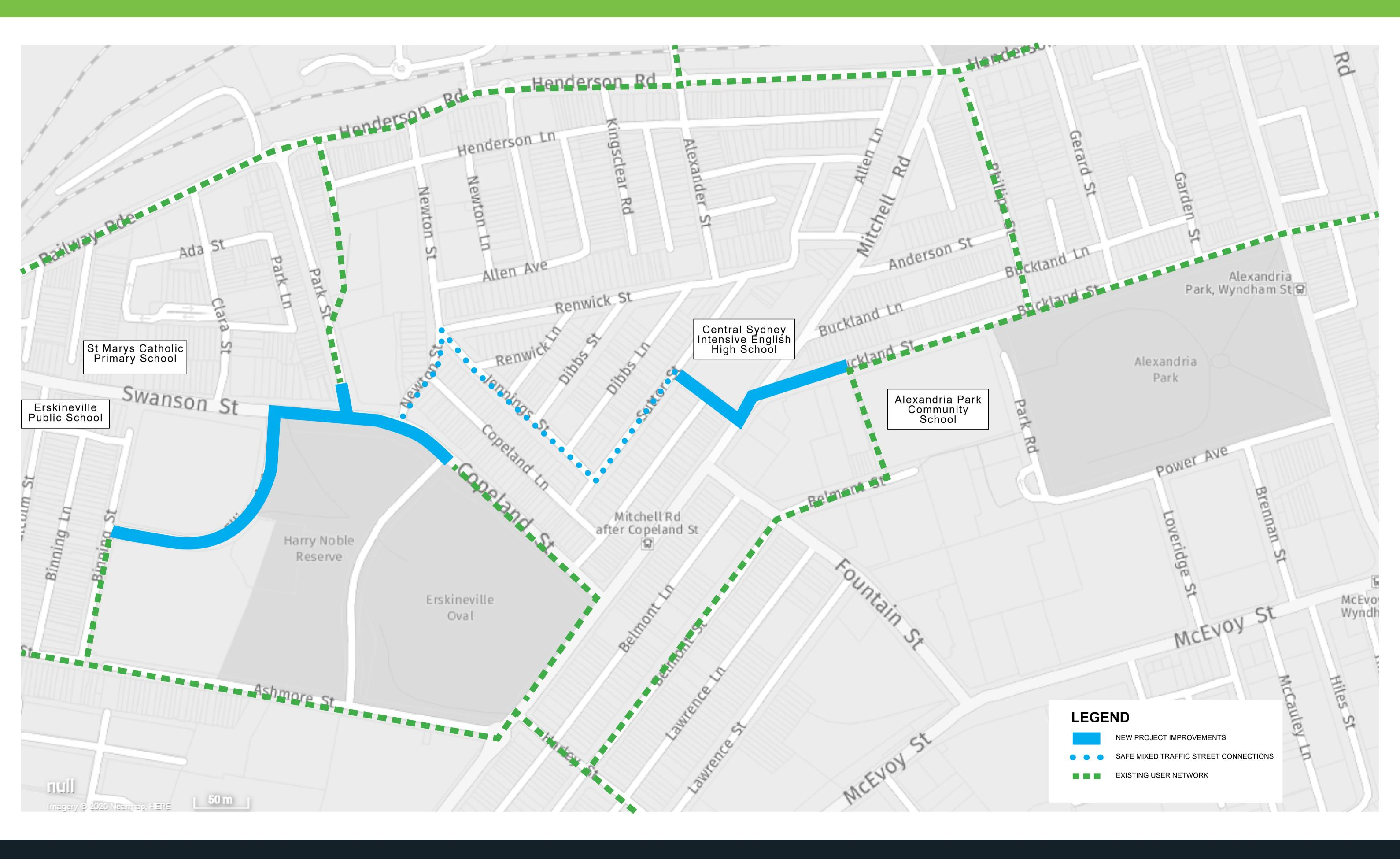
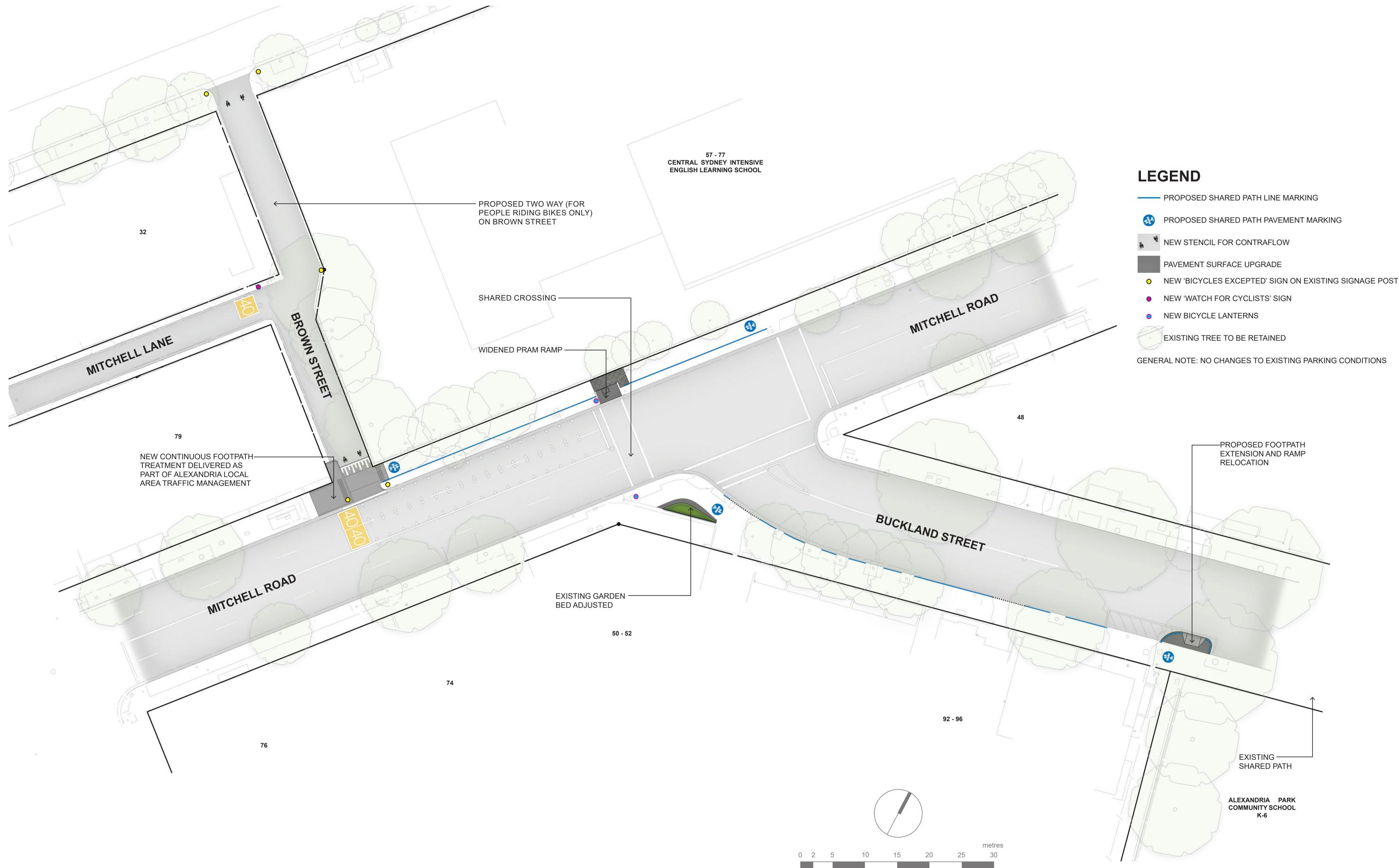
## Safe Routes to School - Context Map



### Sydney2030/Green/Global/Connected

# CITY OF SYDNEY 🐵

## **Safe Routes to School** Cycling and walking improvements to Brown Street, Mitchell Road and Buckland Street



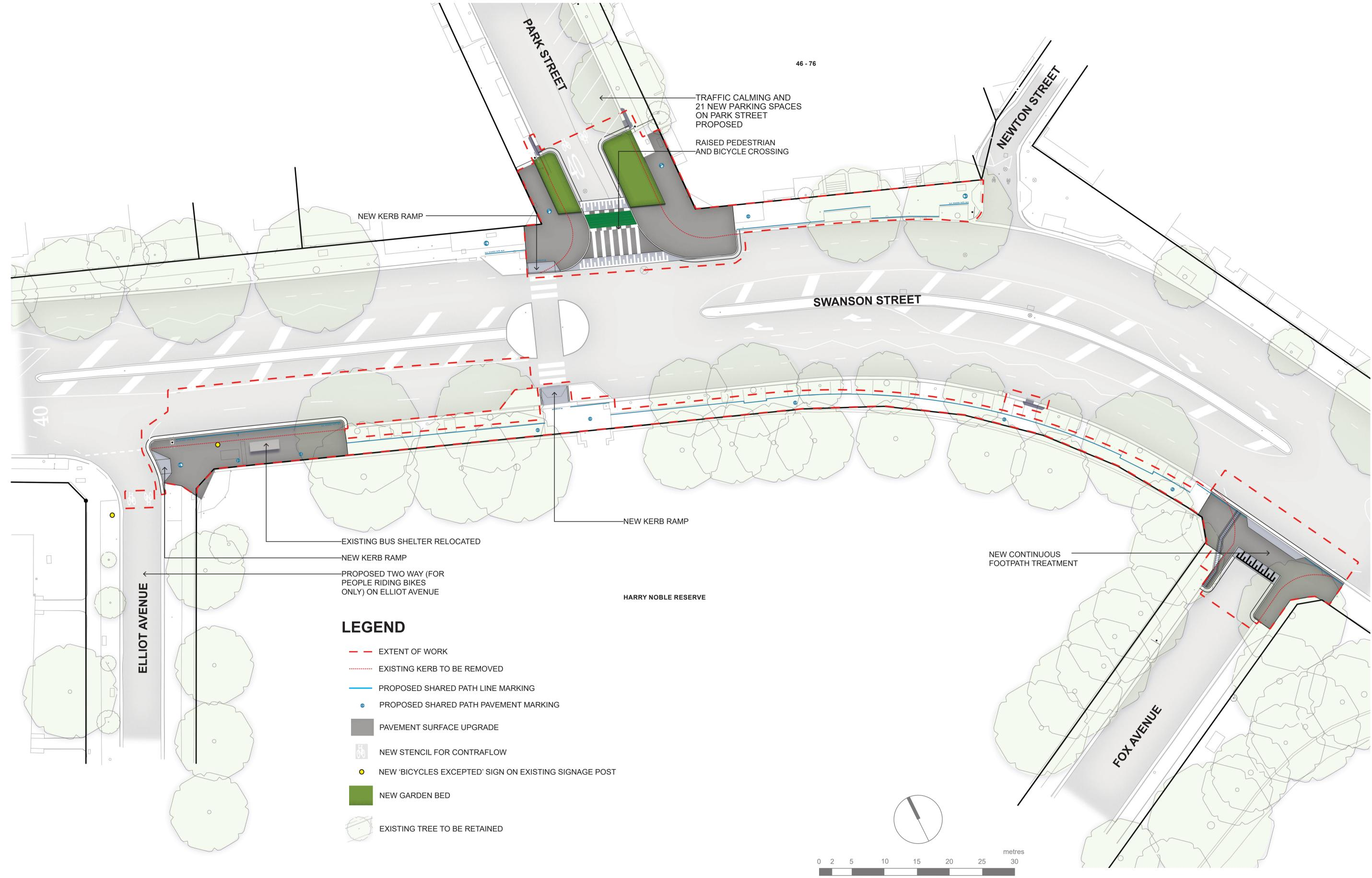
Sydney2030/Green/Global/Connected

# CITY OF SYDNEY 🐵

- PROPOSED SHARED PATH PAVEMENT MARKING

GENERAL NOTE: NO CHANGES TO EXISTING PARKING CONDITIONS

# **Safe Routes to School** Cycling and walking improvements to Swanson Street



### Sydney2030/Green/Global/Connected

