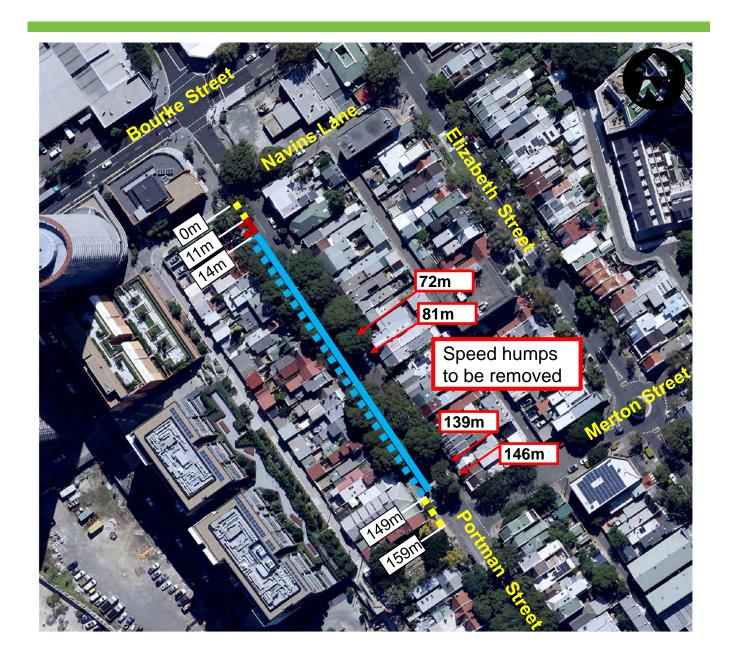


Portman Street, Zetland

(between Navins Lane and Merton Street)



City of Sydney

Existing

- "2P 8am-10pm Permit Holders Excepted Area 35"
- ■ "No Parking Car Share Vehicles Excepted"
- "No Stopping"

Change

- "2P 8am-10pm Permit Holders Excepted Area 35" and "60 degree angle parking - Rear to Kerb"
- "No Parking Car Share Vehicles Excepted" and "60 degree angle parking - Rear to Kerb"





Portman Street, Zetland

(between Merton Street and Frog Park Lane)



City of Sydney

Existing

"2P 8am-10pm Permit Holders Excepted Area 35"

Change

"2P 8am-10pm Permit Holders Excepted Area 35" and "60 degree angle parking - Rear to Kerb"







Portman Street, Zetland

(between Sonny Leonard and Hansard streets)



City of Sydney

Existing

"2P Ticket 8am-10pm"

Change

Unrestricted

"No Stopping"





Merton Street, Zetland

(between Elizabeth Street and Portman Lane)



City of Sydney

Existing

"2P 8am-6pm Monday-Friday"

Unrestricted

"No Stopping"

Change

"2P 8am-10pm Permit Holders Excepted Area 35" and "60 degree angle parking - Rear to Kerb"

"2P 8am-10pm Permit Holders Excepted Area 35"



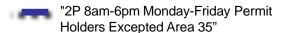


Hansard Street, Zetland

(between Joynton and Dunning avenues)



Existing



Unrestricted

"No Stopping"

"No Parking Car Share Vehicles Excepted"

Change

Unrestricted

"2P 8am-10pm Permit Holders Excepted Area 35"

"2P 8am-6pm Monday-Friday"

"Mobility Parking"

"Loading Zone 7am-6pm Monday – Friday"

"No Parking Car Share Vehicles Excepted" and "60 degree angle parking - Rear to Kerb"





Portman Lane, Zetland

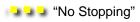
(south of Merton Street)



City of Sydney



Change
"No Parking"







Christies Lane, Zetland

(between Merton Street and Frog Park Lane)



City of Sydney



"No Stopping"



"No Parking"

