### **Attachment A6**

## **Landscape Report**



# CONTENTS

SITE ANALYSIS	3
EXISTING STREET CHARACTER	2
TREE LOCATION PLAN	Ę
LANDSCAPE VISION	6
PLACE PRINCIPLES	7
CITY OF SYDNEY STRATEGIC ALIGNMENT	8
STREET TREE MASTER PLAN	8
LANDSCAPE OPPORTUNITIES	S
GROUND PLAN	10
GROUND DETAIL PLAN	1
PODIUM/ROOFTOP PLAN	12
PODIUM PLAN	13
ROOF PLAN	14
PLANTING STRATEGY	15

### SITE ANALYSIS | LANDSCAPE



Walkable large open spaces

Walking Distances

Open space

Train Station

Future Metro Station

Large Streets Canopy Coverage

LEGEND

### **EXISTING STREET CHARACTER**

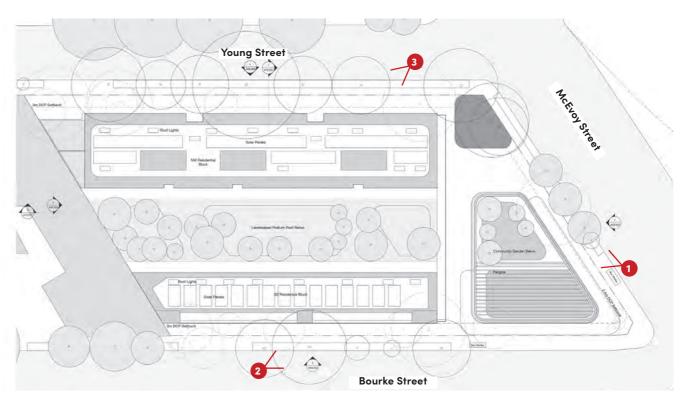
To the east is the 'Sydneygate' former industrial lands which has been redeveloped into mixed-use precinct over the last decade. To the north of the site is the danks street south mixed-use urban renewal precinct set within the former Sydney water site and surrounding former light industrial precinct to the north and north-west. To the south and south-west of the site are 1-2 storey light industrial and retail showroom premises along Young St and Powell St, within older brick and masonary built form.

The street tree character along Young and McEvoy street is primarily Australian native Eucalyptus and Corymbia which create a lush green street environment. The street character along Bourke street is a combination of native and exotics which creates a strong canopy coverage for the street.









### TREE LOCATION PLAN

#### TREE SCHEDULE 1. Eucalyptus scoparia 27. Lophostemon confertus 2. Corymbia citriodora 28. Tristaniopsis laurina 3. Eucalyptus saligna 29. Platanus × acerifolia 4. Eucalyptus saligna 30. Platanus × acerifolia 5. Corymbia citriodora 31. Liquidambar styraciflua 32. Lophostemon confertus 6. Corymbia citriodora 7. Corymbia citriodora 33. Platanus × acerifolia 8. Eucalyptus punctata 34. Lophostemon confertus YOUNG STREET 9. Eucalyptus saligna 35. Tristaniopsis laurina 10. Platanus × acerifolia 36. Tristaniopsis laurina 15 37. Eucalyptus saligna 11. Eucalyptus microcorys 9 0 8 **B** 660 **2** 38. Casuarina cunninghamiana 12. Eucalyptus microcorys 13. Eucalyptus microcorys 39. Cupaniopsis anacardioides 10 14 2 3 14. Corymbia citriodora 16 0 15. Eucalyptus microcorys 16. Eucalyptus microcorys 17. Corymbia citriodora 3B 115sqm (2 Storey) 18. Corymbia citriodora 19. Eucalyptus robusta 20. Syagrus romanzoffiana 21. Syagrus romanzoffiana Studio 43 sqm 22. Syagrus romanzoffiana 13 23. Eucalyptus nicholii 24. Liquidambar styraciflua 25. Eucalyptus saligna 6 m 90 sqm 26. Platanus × acerifolia **LEGEND** PODIUM AMENITY . Trees to be removed 9 m Existing trees to be retained COMMERCIAL 500 sqm 12 m 33 32 333 23 25 29 24 BOURKE STREET

SCALE 1:500@A3

### LANDSCAPE VISION

An important new place in the heart of Waterloo; a bustling community diverse in its offerings. Flexible spaces for living, for Shop, for play, or to just simply, 'be'.



#### PLACE PRINCIPLES



Embrace sustainability

inside/outside



#### **COMMUNITY AT HEART**

Creating a local destination for waterloo to meet the long-term needs of current and future residents, businesses and visitors

#### A PLACE THAT WELCOMES ALL

Catering for a broad demographic, the offering is equally attractive for workers during business hours and families for social gatherings.

#### **EMBRACE SUSTAINABILITY**

The design embraces best practice landscape sustainability through the retention of a majority of the generous street trees to create an inviting, sustainable place to live, work, and visit.



#### EMBRACING THE SITES HISTORY

The public domain with respond and recognising the history of the site and bringing the past to the present through materiality, urban elements and public art.

#### INSIDE / OUTSIDE CONNECTIONS

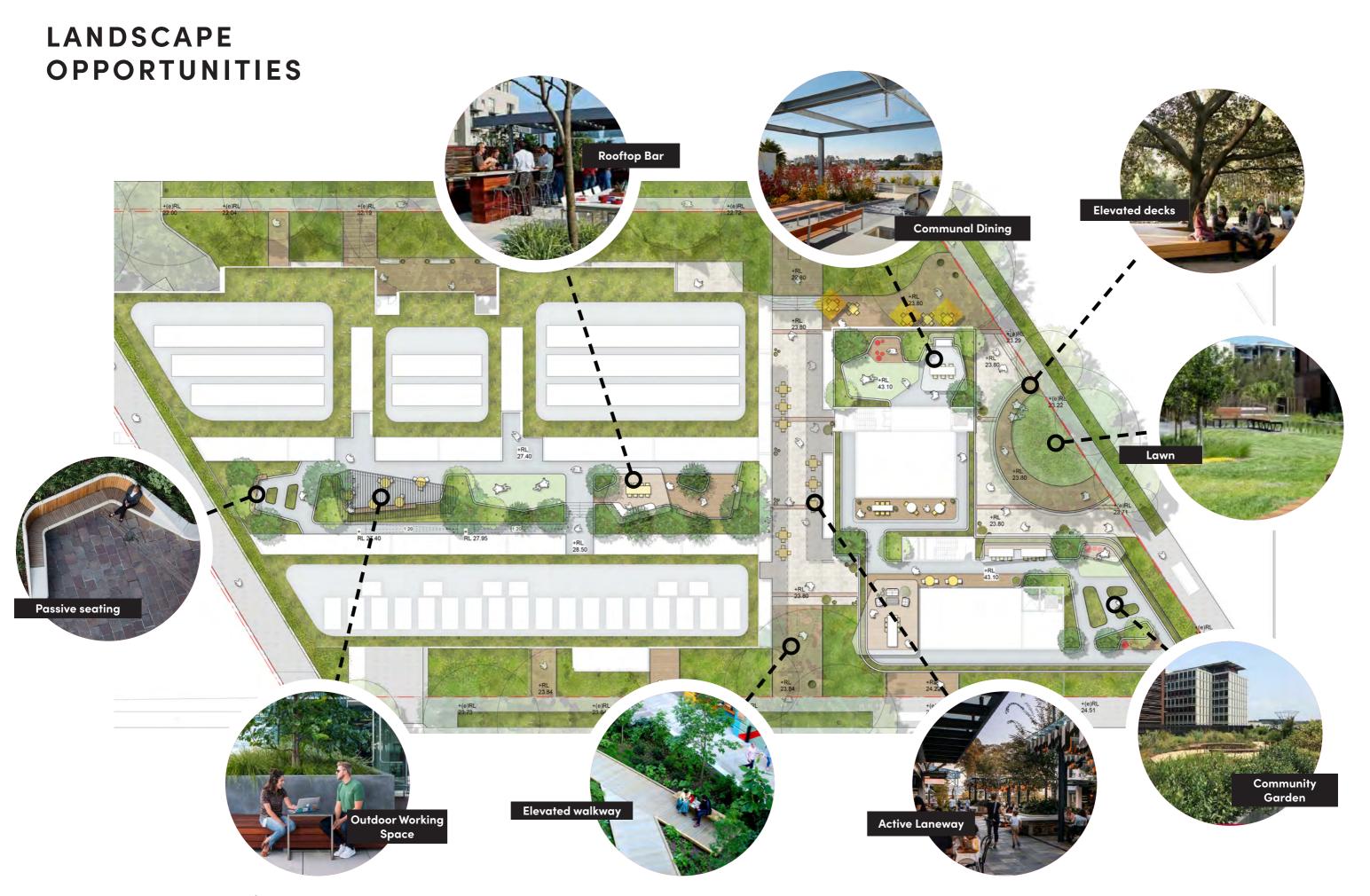
Biophilic design underpins the landscape approach, with a focus on maximising visual and physical connections with nature throughout the public domain and built form.



L-DA-7

### CITY OF SYDNEY STRATEGIC ALIGNMENT STREET TREE MASTER PLAN







⑤ Awning

N 0 5 10 15 2

### GROUND

### **DETAILED LANDSCAPE PLAN**

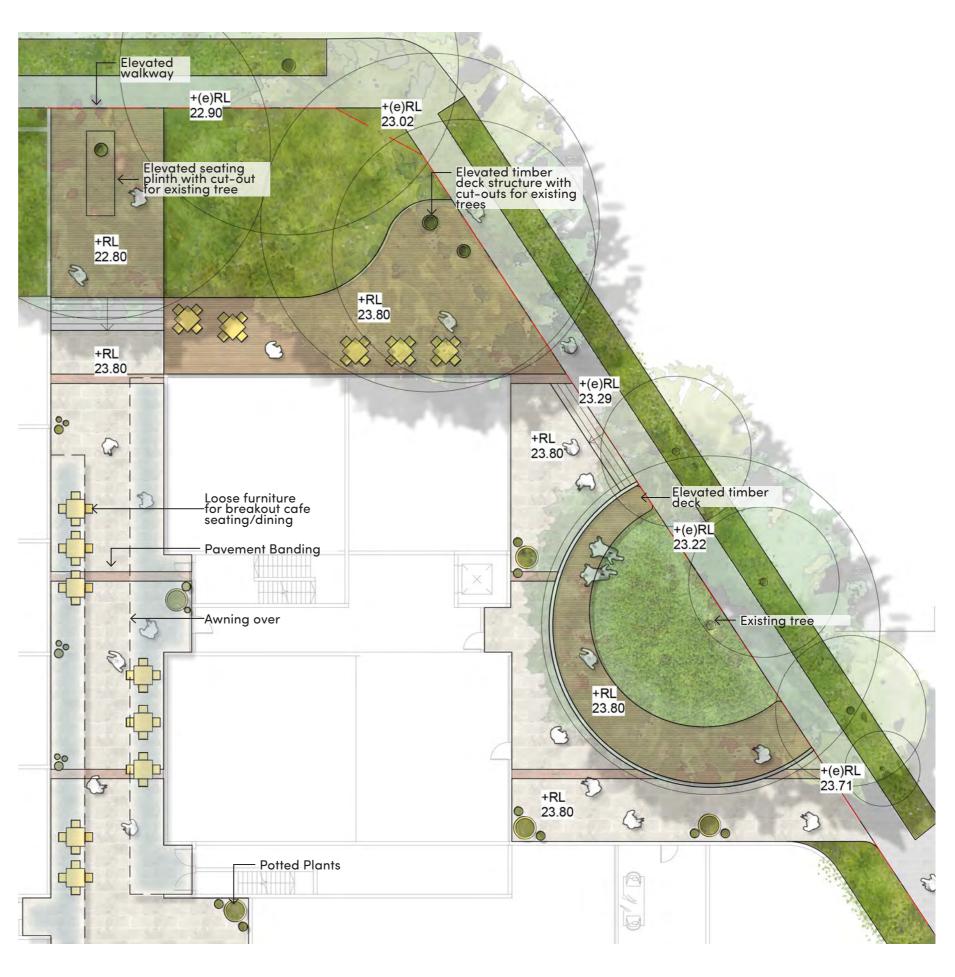






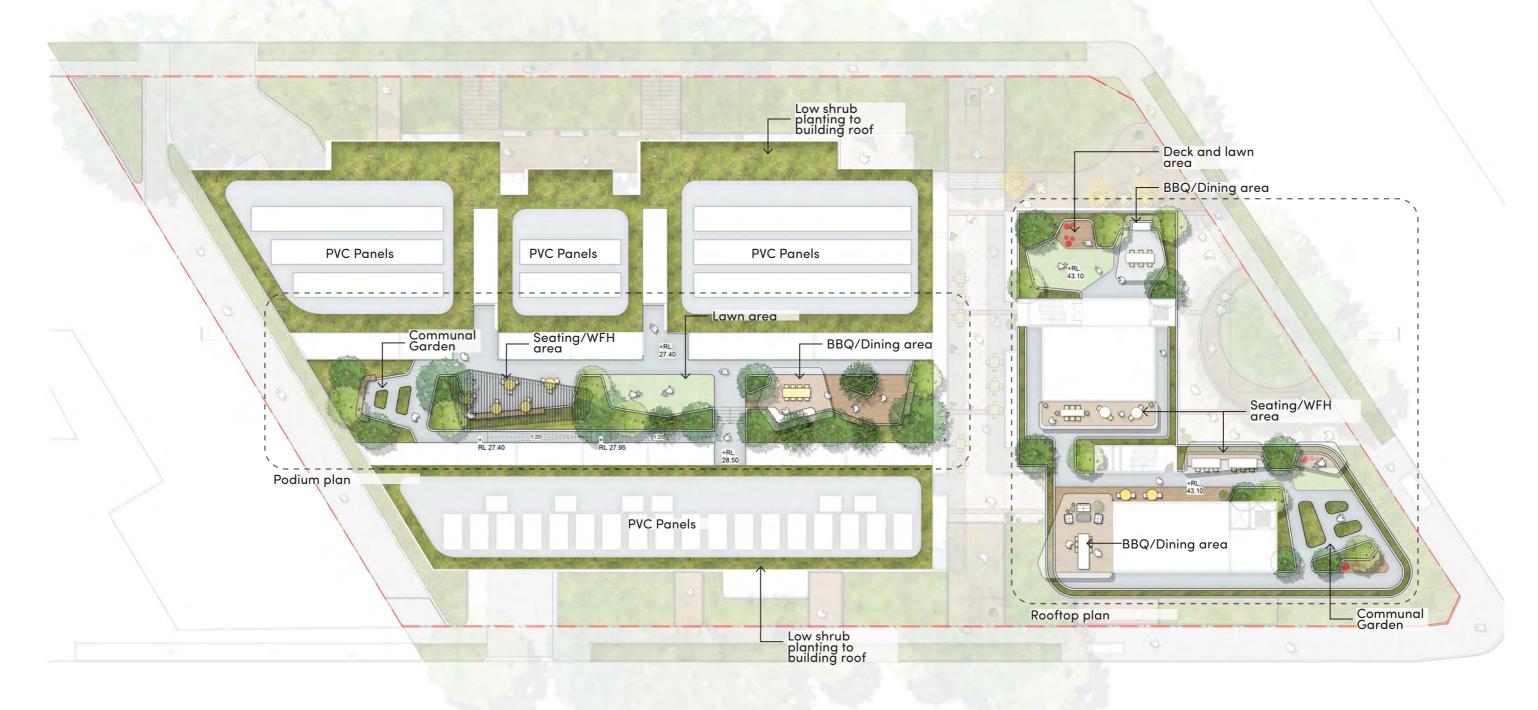






### PODIUM/ROOFTOP PLAN

### LANDSCAPE PLAN






### **PODIUM PLAN**

### **DETAILED LANDSCAPE PLAN**










SCALE 1:200 @A1 - 1:400@A3

 $\bigcirc$  N

### **ROOF PLAN**

### **DETAILED LANDSCAPE PLAN**













### PLANTING STRATEGY

The site is located on the Botany aquifer, an ancient sand basin featuring open heathland vegetation, ridges, lagoons and soaks. Nearby landscapes include, banksia scrub on headlands and temperate rainforest gullies.

This landscape is the home of the Dharawal people, the traditional custodians who understood their land in six seasons each representing spatial variations, materials and landscape – the flow of plant and animal resources on which they relied.

We see these underlying 'lost' landscapes as significant, incumbent on us to return, interpret and adapt them in the making of this new place - to respect our first people custodians, to strengthen local biodiversity & resilience, while ultimately connecting people with place.

The landscape strategy will consult and engage with the First Nations Australians in selection of the appropriate flora for the site.

Hibbertia scandens Snake Vine Grevillea buxifolia Red Spider Flower Xanthorrhoea australis Grass Tree Juncus usitatus Common Rush Coastal Wattle Melaleuca linariifolia Banksia integrifolia Coast Banksia Acmena smithii Lilly Pilly Carex appressa Tall Sedge Grevillea speciose Red Spider Flower Snow in Summer NATIVE SHADE SPECIES

Asplenium australasicum Birds Nest Fern Asplenium nidus Birds Nest Fern

Archontophoenix

cunninghamiana Bangalow Palm

Howea forsteriana Kentia Palm



#### SYDNEY

35 Wellington St Chippendale NSW 2008 P (02) 8394 9990 ABN: 77 097 739 663

turfdesign.com