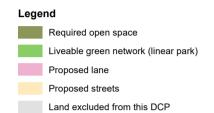
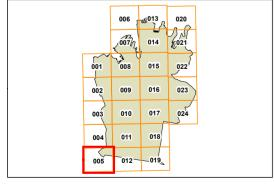
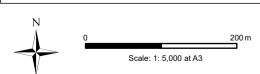
CITY OF SYDNEY 🚭

Sydney Development Control Plan 2012

Proposed open space map Sheet 005







Copyright @2022 City of Sydney Council. All Rights Reserved. This map has been compiled from various sources and the publisher and/or contributors accept no responsibility for any injury, loss or damage arising from the use, error or omissions therein. While all care is taken to ensure a high degree of accuracy, users are invited to notify Council's Spatial Services of any map discrepancies. No part of this map may continue the control of the sydney council in the control of the council in the co

Projection: MGA Zone 56 Datum: GDA94 Paper Size: A3 Prepared By: SPUD Printing Date: August 10, 202 File: SDCP2012 POS mxd

